# NEW **Street and** People **Oriented design**

Study case: Jakarta, Indonesia





Institute for Transportation & Development Policy Pre-Event 3: Training Course Ulaanbaatar, 2 October 2018



Even in secondary or urban village streets, city makes people do not have safe space to walk

KOST

ZURCI

32

# **"CITIES** are human habitats and we humans are PEDESTRIANS."

Just as fishes need to swim or birds need to fly, humans need to walk

- Enrique Penalosa -

## **How to Plan**

Mapping all the transits

(Transjakarta, KRL, MRT, LRT)

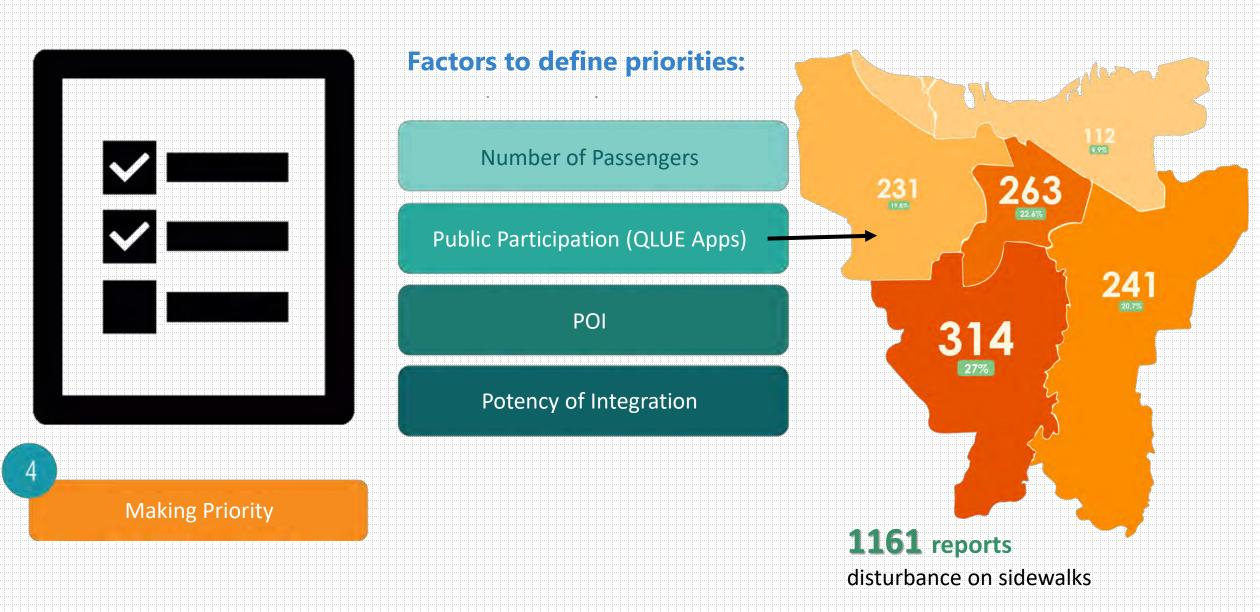
Buffering 500m


2

#### Choose the streets and areas

3

## **How to Plan**





## **Complete Street**



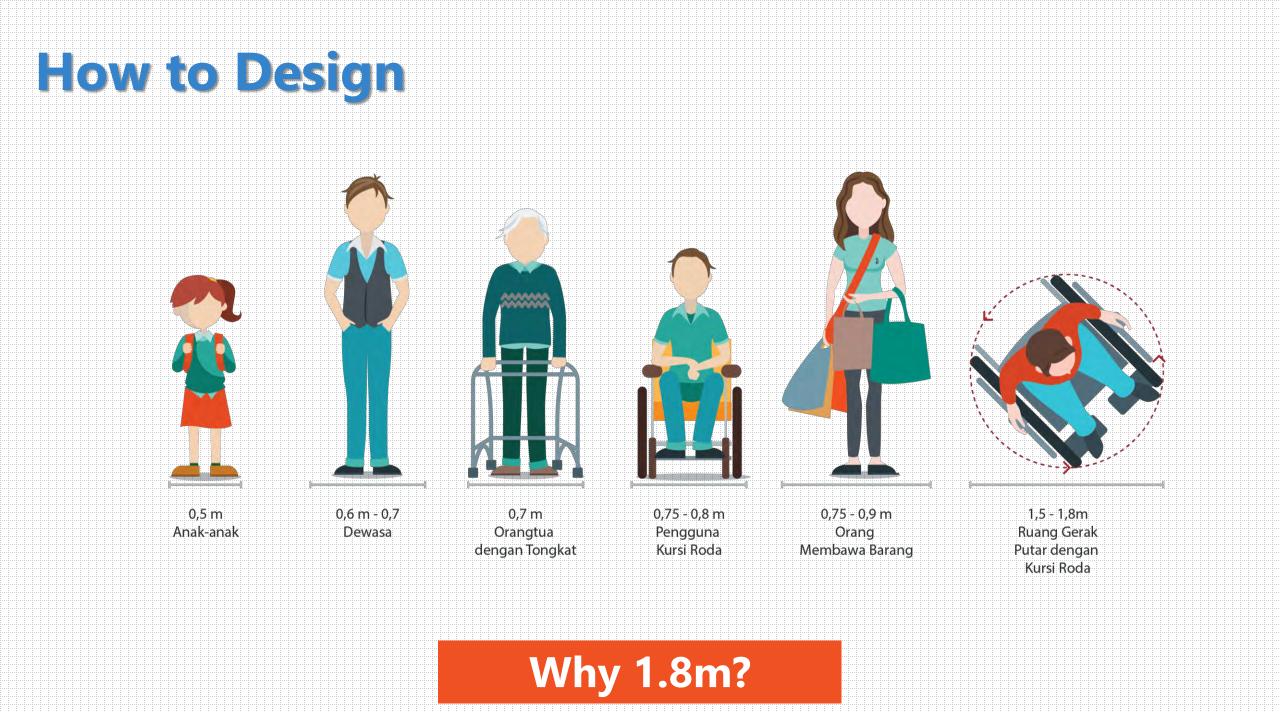
Start with the space for people (sidewalk)



Put the dedicated bus lane (and/or bike lane)



Less space for private vehicles lane (push to shift)











Walkways
Crossings
Access to Transit
Complementary Uses
Access to Food
Access to Public Spaces

Speed
Lightings
Bollards
Driveways Density
Pedestrian Refuges
Sidewalk Extension
Curbs

Shades and shelters
Active Frontage
Permeable Frontage
Small Blocks
Seating
Tree/Plant/Landscape
Waste Bins
Place making

## **How to Implement**

## Government

Support and do the data collection and analysis for the recommendation Support the design guidance by launching the Jakarta NMT Vision & Design Guideline Give assistance on construction period Hold workshop to the several related agencies

-

÷

-----

### **Public**

Site visits Walking tours Public discussions Park(ing) day Crowd content on social media

\_

-

-

- #PedestrianFriendly Certifications

## **Recent Issues**

### Pedestrian bridge near HI traffic circle to be dismantled



News Desk

The Jakarta Post

Jakarta | Mon, July 23, 2018 | 10:36 am



#### Commentary: Down with bridges, let's reclaim our streets

Like

👍 Like



Like

The Jakarta Post

Jakarta | Wed, August 1, 2018 | 09:27 am



#### New pelican crossing installed for pedestrians' convenience

News Desk JP The Jakarta Post

Jakarta | Tue, September 4, 2018 | 08:56 pm



■ 4 ÷ ○ ·

¥ 🏟 🗟 📶 32% 🗋 06:20

#### Tweet



iGrow Naija (BNGN 1) >) @Unclebm\_PR

#### Abeokuta.

The longest pedestrian bridge in sub-Saharan Africa. AKA bridge of confusion.

If you can cross this bridge without missing turn, You are in full control of your destiny.



 $\Box$ 

3:36 pm · 28 Aug. 18 Tweet your reply



## Not Only in Indonesia

Sarinah intersection Feb, 2018

:

3

discourse of the second

Google

1. No at-grade crossing

×

2 transjak

- 2. Bridge to cross and to access BRT station
- 3. No bus lane separator

Image capture: Feb 2018 @ 2018 Google Hong Kong Terms Report a problem



Sarinah intersection Aug, 2018

- 1. At-grade crossing
- 2. At-grade access to BRT Station
- 3. Full separator for bus lane
- 4. Sidewalk extension
- 5. Tactiles

# **Public Collaboration**





Interviewing elderly



Children activities



Interviewing disabilities



Children mapping



Drawing my kampung



Men discussion

# **Public Collaboration**







Invite any locals, volunteer, and students to join the field survey or to score the neighbourhood


# **Public Collaboration**
















Thematic improvement based on collaboration with locals



Thematic improvement based on collaboration with locals

- 1. Transjakarta Danau Agung Station
- 2. Public Space
- 3. Open Space
- 4. Mural Wall
- 5. Bank Sampah
- 6. Mural Wall
- 7. Healthy House
- 8. House of Pak Tarno
- 9. Composting Alley
- 10. Lapangan Putih



Divide the participants into 3 groups Do the walking audit


Do not forget to take notes and pictures

Discuss the findings & the feelings

Go back to the room and write, draw, or do anything with the tools Recommend the ideas

It can be detailed strategies with the steps or general short plan Present the ideas

Do 5 minutes group presentation & share the ideas



Institute for Transportation & Development Policy



www.itdp-indonesia.org



**f** ITDP indonesia

