BANGKOK : กรุงเทพมหานคร

Population : 5.495 Millions (Register)

+ 1.9 Millions (Daytime Pop.)

+ 7.11 Millions (Nighttime Pop.)

Population Density : 3,625 Persons/Sq. Km. Registered Households : 2.59 Millions

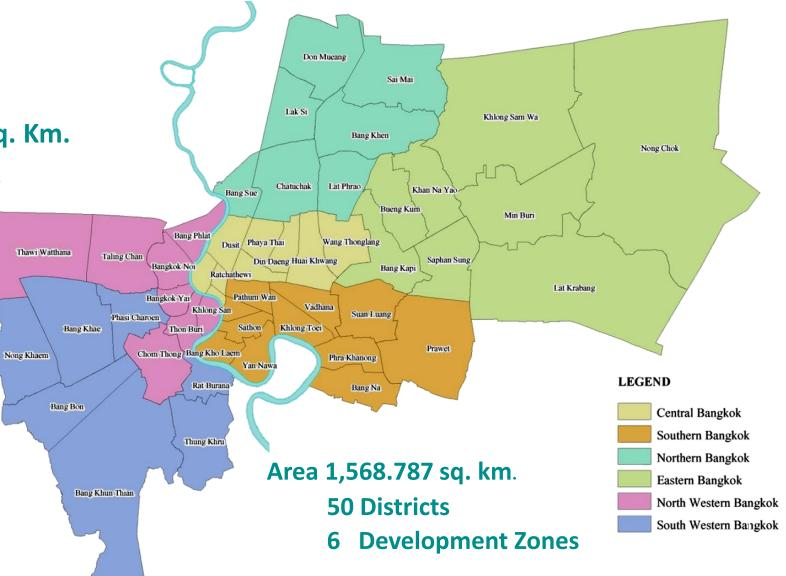
Mass Rapid Transit :

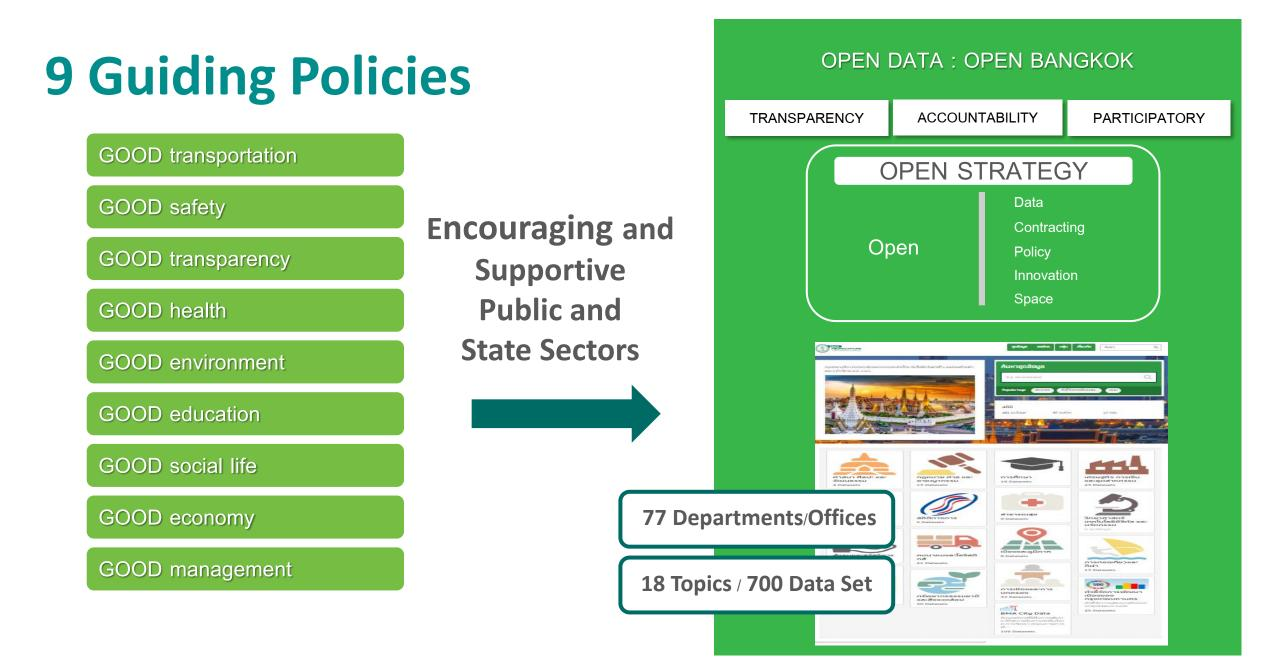
11 Lines 297 Stations 466 Km.



7,115.4 km. of sewage 2,948 km. of canal







Traffic Management



Bangkok Traffic Signal Control and Monitoring System

Area Traffic Control

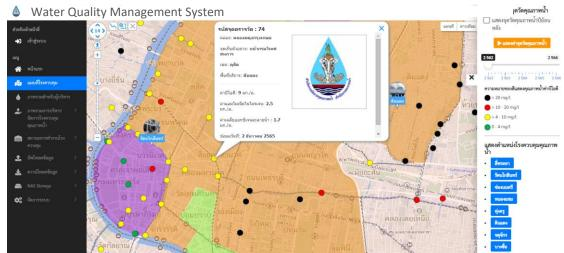
Flood and Water Quality Management

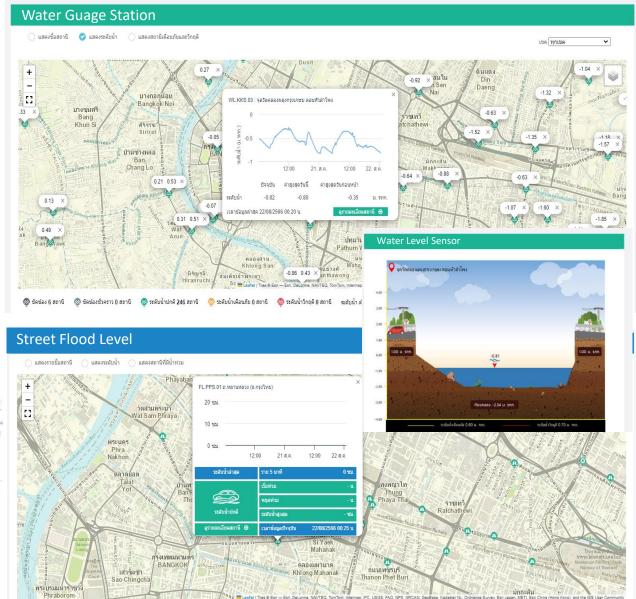
Proactive water management project

Integrating telemetry system with flood prevention system control center of the BMA

Water quality management system

Management of water consumption information Water quality information management system





🧔 สถานีวัดน้ำท่วมถนน (97 สถานี) 🛛 🌒 ขัดข้อง 0 สถานี 🌑 ขัดข้องขั่วคราว 0 สถานี 🌑 ปกติ 97 สถานี 🌻 น้ำท่วมยังเล็กน้อย 0 สถานี 🛑 น้ำท่วม 0 สถานี



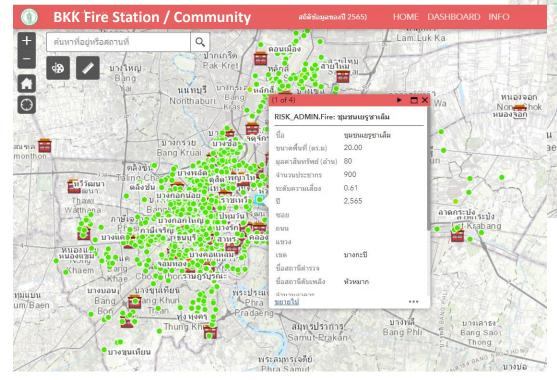
🔗 สถานีวัดน้ำท่วมถนนในอุโมงค์ (7 สถานี) 🛛 🌒 ขัดข้อง 0 สถานี 🌑 ขัดข้องชั่วคราว 0 สถานี 🌑 ปกติ 7 สถานี 🍚 น้ำท่วมขังเล็กน่อย 0 สถานี 🔮 น้ำท่วม 0 สถานี

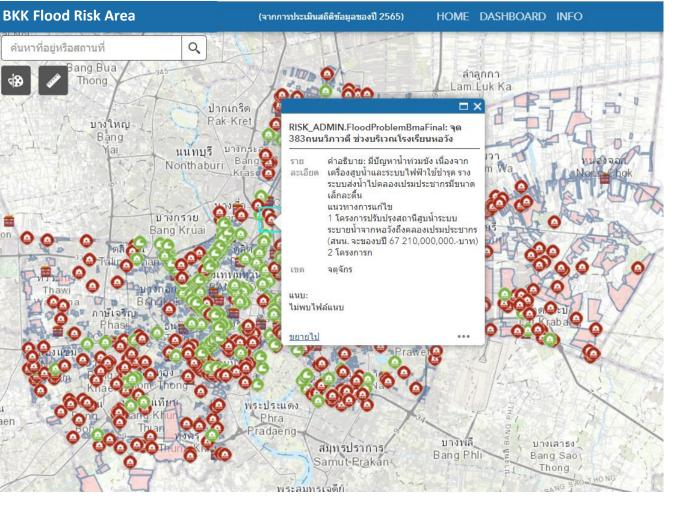
BKK Risk Map

Developing BKK Risk Map, a digital database on risky locations in Bangkok

Accumulate a database of relevant information such as dark unlighted locations, crime rates, accident rates, flood data, data on low-lying areas, factory statistics, etc., to compile BKK Risk Map

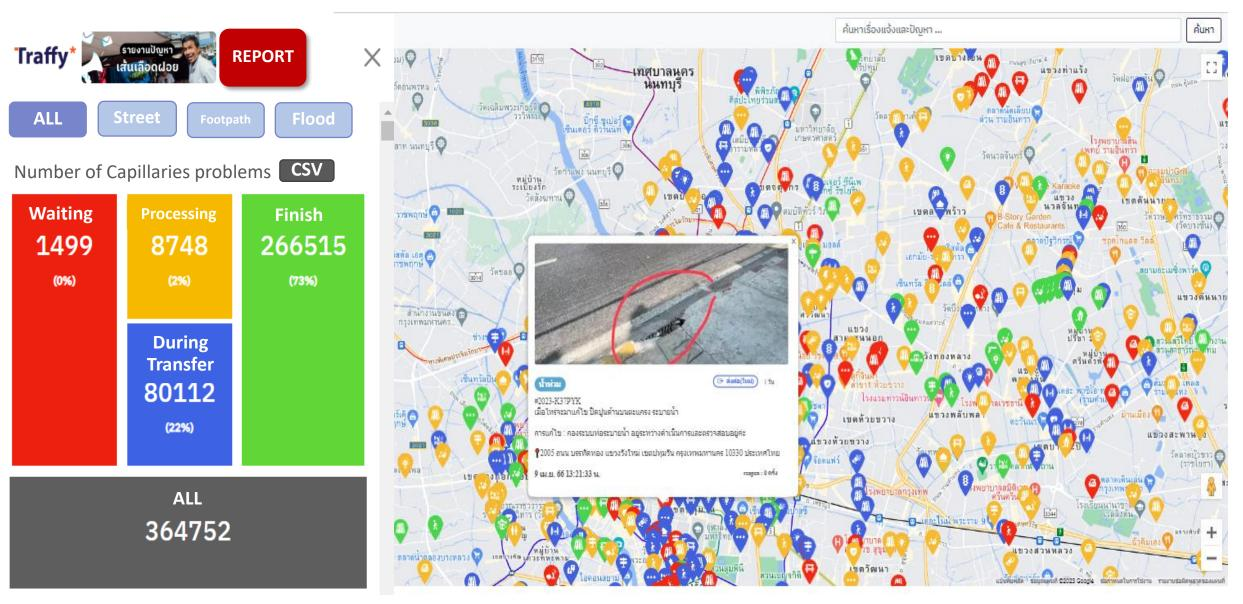
ธมณฑล

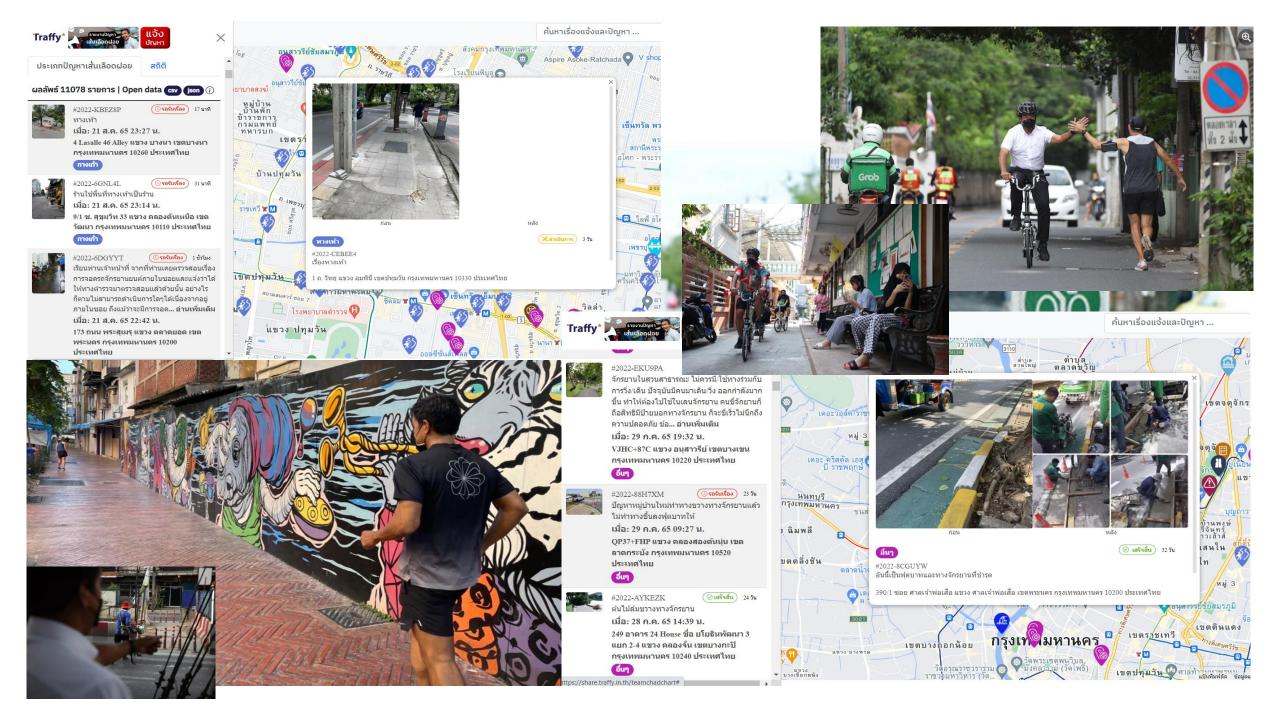




Capillaries (Micro Issues)

Bangkok residents can report problems through the Application "Traffy Fondue"





Expectation from the smart city training workshop

"Capillaries" help to make the main "Arteries" of Bangkok strong

...the small things that make a big difference to people's day-to-day lives...

