

Total land area

676,577 Km²

Population

55.4 million (2006)

Growth rate 2.02%

Vehicle

1027345



EST Relating Policies & Legislations

- National Environment Policy (1994)
- National Health Policy (1993)
- Myanmar Agenda 21 (1997)
- Motor Vehicle Law (1964) & the Law Amending the 1964
 Motor Vehicle Law
- Motor Vehicle Rules (1989)
- The Defile Traffic Act (1907)
- The Highways Act (1907)
- The Towns Act (1907)
- The City of Yangon Municipal Act (1922) & the Law Amending the City of Yangon Municipal Act (1991)

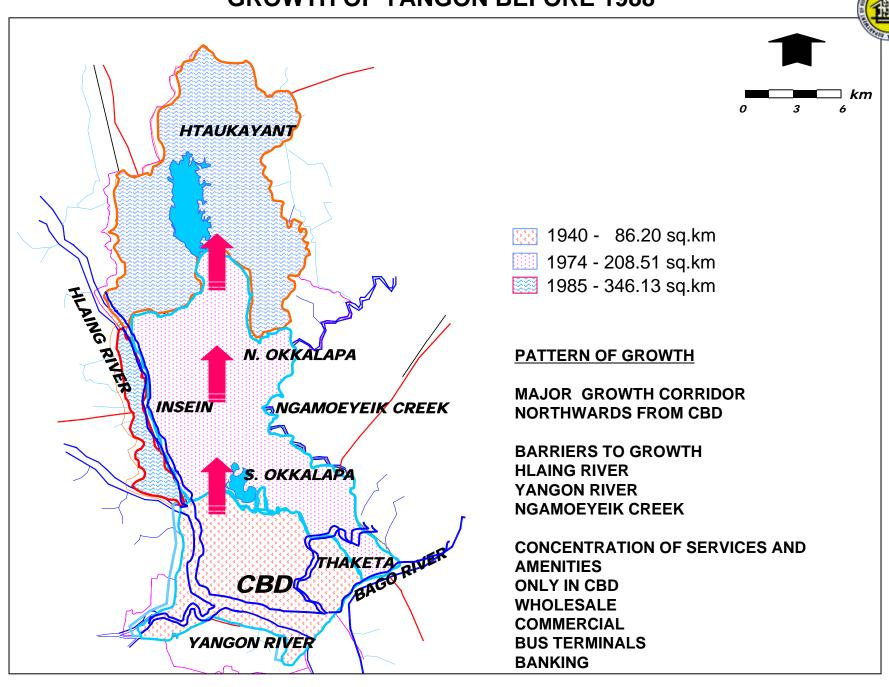
EST Relating Policies & Legislations

- The Petroleum Act (1934)
- The Factory Act (1951)
- The Union of Myanmar Public Health Law (1990)
- The Private Industrial Enterprise Law (1991)
- The Mandalay City Development Law (1992)
- The Development Committee Law (1993)
- The Science & Technology Development Law (1994)

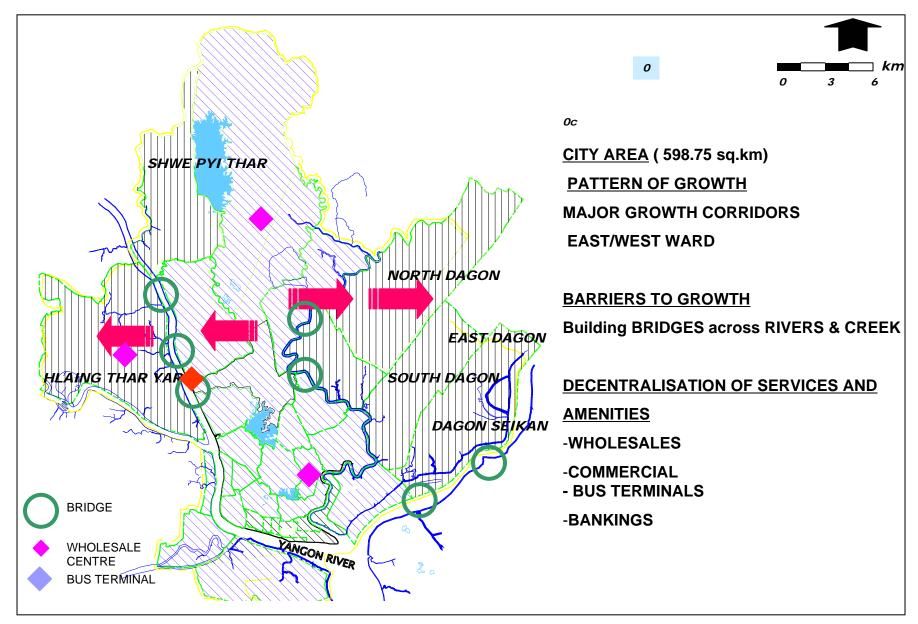




GROWTH OF YANGON BEFORE 1988

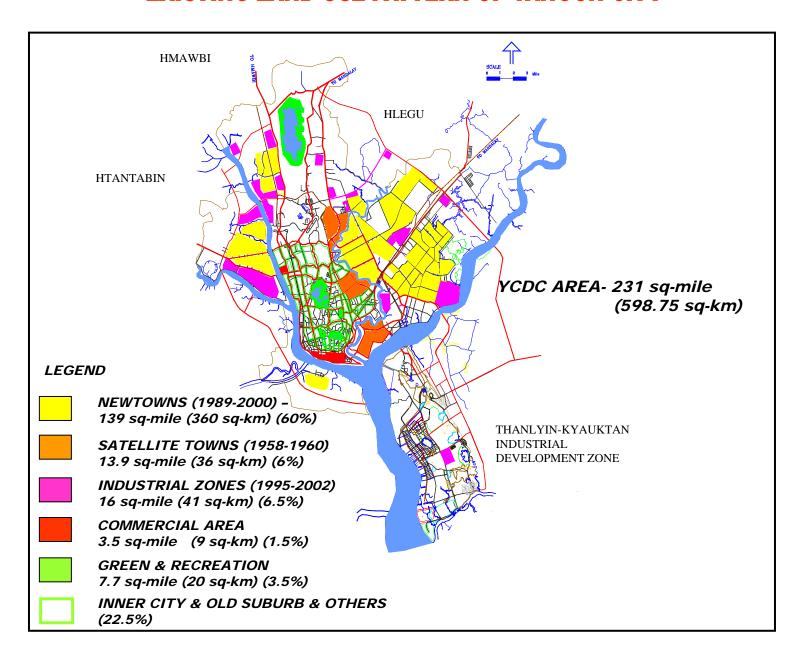


GROWTH OF YANGON AFTER 1988



EXISTING LAND USE PATTERN OF YANGON CITY




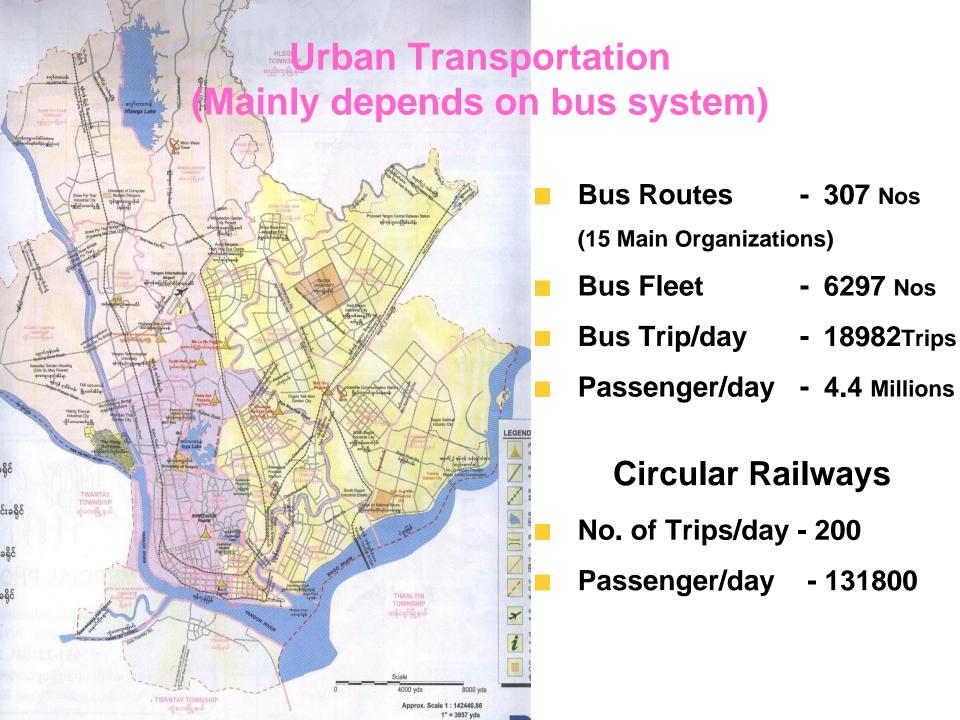


Urban Transport

Jan 2008 for Yangon

- 15 bus lines, 4.4 million passengers/day
- 200 trips/day of circular trains (4085814 passengers)
- 10 number of river ferries/day to other side of Yangon (1184984 passengers)







Types of public transport vehicles in Yangon






Current Plans of Yangon Urban Transport

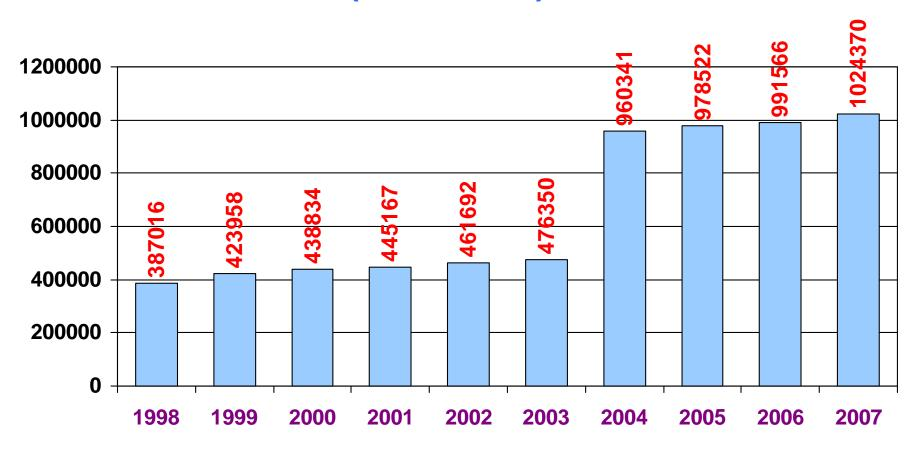
- Parking fees hourly in CBD
- No parking or stopping in the four main arterial roads of CBD (morning & evening peak hours of office days)
- No alongside parking at 6 lane-traffic roads
- New public transport lines: Bandoola & Shwe At-the (air-conditioned bus)
- Road infrastructure in Yangon (mile)
 - -Tar 274, Hard Core 184, Earth 264(1988)
 - -Tar 1268, Gravel 5, Hard Core 300, Earth 304(2007)
- Taxi service: 6185 Nos. of taxis

Number of registered vehicles as of Jan 2008



	Whole Country		Yangon Division	Mandalay Division
•	Passenger Car	214821	133350	42128
•	Truck (Light Duty)	23835	13925	2019
•	Truck (Heavy Duty)	33080	9741	6083
•	Bus	19399	10681	2775
•	Two Wheel	655777	3054	217126
•	Three Wheel	5318	_	1547
•	Optional Vehicle	12744	8927	1470
•	Trawlergi	62371	2285	8146
	Total	1027345	181963	282294

Growth of Vehicle Population (1998-2007)



Non-motorized transport

- Bicycles and trishaws are used in the suburbs of Yangon and other major Cities
- Bicycles are widely used in Mandalay
- NMV are used in all country sides (except hilly regions)
- NMV are limited to CBD of Cities during day time



Challenge: Traffic delay and jam by NMV if permitted to CBD and busy roads.

Plan/ Programs to address Climate Change Issue

- Myanmar is a party to the United Nation Convention on Climate Change (UNFCCC) and its Kyoto Protocol. As a follow- up activity of the protocol, the NCEA is doing activities to implement the National Communication Project starting from 2008
- Regarding the CDM Project, there is no example project in transport sector so far.

Road Safety

- Restriction imposed by the Trade Council on the model number and manufacturing year of imported car has prevented an accumulation of old cars in Myanmar.
- Target for reduction of traffic accidents (2004-2009)
 - To reduce 50% of traffic accidents
 - To reduce death rate by 25%
 - To increase helmet wearing
 - To increase seat-belting nation-wide





Measures to traffic congestion and problems

- (a) Traffic police patrols are placed along the main roads of Yangon
- (b) Using one-way road system
- (c) Defining no entry zone for slow moving vehicles
- (d) Defining no entry zone for over 3 tons vehicles
- (e) Prohibited car parking at a particular roads
- (f) Prohibited car parking at a particular roads in the morning and evening hour
- (g) Permit only passenger buses to use right way of the road
- (h) Defining "No Horn Zone" in CBD area

Statistics of traffic accidents

- Whole country Accident 6583, Injury 12358, Death 1527 Fatility/10000 people 14.91 Fatility/100000 people 2.06
- Yangon Accident 1319, Injury 2498, Death 208
 - * Challenges: Most of the accidents- by drivers' violation
 - Current Plans:-Enhancing to increase driving training schools
 - Compulsory attendance to driving training schools before driver license test
 - Cancellation & withdrawal of driving license
 - Traffic education & publicity
 - Educative exhibition, talks & traffic rules competition
 - Road safety research
 - Administrative actions & effective actions
 - Using CCTV cameras at peak junctions
 - Active cooperation & cooperation

Air quality monitoring

• Air monitoring was conducted in 3 selected sites in Yangon: commercial, residential and surrounding near to industrial zone.

```
❖ Suspended Particulate Matter & Particulate Matter
```

```
- Commercial area 342.58 \mu g/m3, 177.69 \mu g/m3
```

```
- Residential area 168.61 \mu g/m3, 68.59 \mu g/m3
```

```
- Industrial area 127.32 \mu g/m3, 66.95 \mu g/m3
```

```
\bullet NO<sub>2</sub> and SO<sub>2</sub>
```

```
- Residential area 1.14 \mu g/m3, 23.22 \mu g/m3
```

- Industrial area $0.37 \mu \text{ g/m}3, 28.36 \mu \text{ g/m}3$

• "No legal instrument or institutional mechanism exists for monitoring ambient air quality and air pollution."

Traffic noise management

- Practicing Standard of Road Transport Administration
 Department Noise Max db 115
- Using apparatus for initial and renewal registration (road worthiness, measures for noise and emission)
 - Weigh Bridge
 - Exhaust Emission Tester
 - Head Lamp Tester
 - Brake Tester
 - Side Slip Tester
 - Sound Level Tester



Cleaner fuel

- Road Transport Administration Department has been equipped inspection devices to respond automobile source air pollution.
- Using CNG in place of petrol and diesel (short term) and bio-fuel (long term)



 Number of vehicles- Gasoline Diesel CNG LPG 813137 199272 14884 52

- CNG stations: 38
- The Government is encouraging the use of CNG for City transportation & commercial vehicles

Jatropha Curcas Plantation

Government is encouraging the plantation of Jatropha through out the country since 2004

➤ Total plantation area

- 1 million acre (0.4 million hectares)

➤ No of plants per acre

- 480 nos.(1190 nos. per hectare)

➤ Oil produce per acre

- 120 to 160 gallons per year

➤ Oil produce per hectare

- 1340 to 1795 liters per year

Vehicle emission control, standards, Inspection and maintainace

- Motor Vehicle Law (1964) and Motor Vehicle Rules (1989)
- Practicing Standard of Road Transport Administration Department Exhaust Emission (Smoke) <50% Bosh Unit
- Prohibition of aged cars (over 20 years of manufacturing) to be registered out of the Yangon City Development Area.
- Renewal interval
 - Annually for motor vehicles
 - Bi-annually for motorcycles





Types of inspection for emission control

- 1. Annual inspection (renewal registration) & initial inspection
- 2. Surprise check inspection
- 3. Patron inspection

System of inspection for emission control

- 1. Visual inspection
- 2. Theoretical inspection
- 3. Inspection with equipment

Enforcing Activities for extreme smoking vehicles

- 1st phase- give warning notice and force to maintain the exhaust system of vehicle
- 2nd phase- withdraw the issued vehicle registration certificate and vehicle inspection certificate
- 3rd Phase- take punishment

Knowledge base, awareness and public participation

- Road safety educative exhibition is held in Yangon bi-annually together with competition
- Road safety educative talks are being carried out (Nation-wide)
- Traffic safety campaign: competition of cartoons, posters, photographs, essays & articles (professional & high school level)
- Prize winning works are displayed at the exhibitions
- Road Safety Week (2007): held nation- wide
 (23 April 2007-29 April 2007)

Thank You