3<sup>rd</sup> Regional Forum on Environmentally Sustainable Transport (EST)

### Initiatives on EST Singapore's Experience

Tai Jo Fen

Research Analyst

Land Transport Authority, SIngapore










#### Introduction

- MOT/LTA plans the long-term transport needs of Singapore, taking care of those who drive as well as those who take public transport.
- 4.5 millions people & 10.3 millions visitors on the move
- Transport statistics
  - RTS Length: 138 km
  - Road Length: 3,262 km
  - Total vehicle population: 835 409





#### Introduction

- UITP Charter on Sustainable Development
- Environmental Policy
- Launch of Land Transport Review 2008
- Publication of National Energy Policy Report & National Climate Change Strategy Report
- Formation of Inter-MinisterialCommittee on Sustainable Development



#### **ENVIRONMENTAL POLICY STATEMENT**

LTA is committed to protecting our environment. We incorporate environmental protection in our strategic decisions and conduct our business in a manner that balances the environmental and economic needs of the communities in which we operate.

We will:

Comply fully with all relevant environmental legislation and

pod environmental practices;

port operators, contractors, nent agencies in a concerted ntally responsible manner.

Date: 1 June 2005



#### Overall Strategies for EST




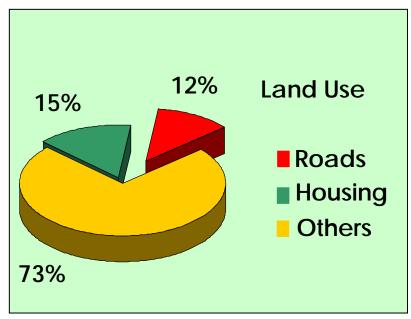
Making Public
Transport the Choice
Mode

Needs

**Managing Road Usage** 

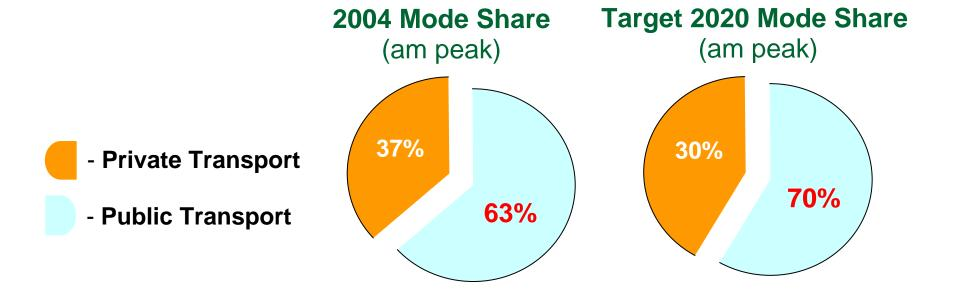






Increase in travel demand must be met largely by public transport







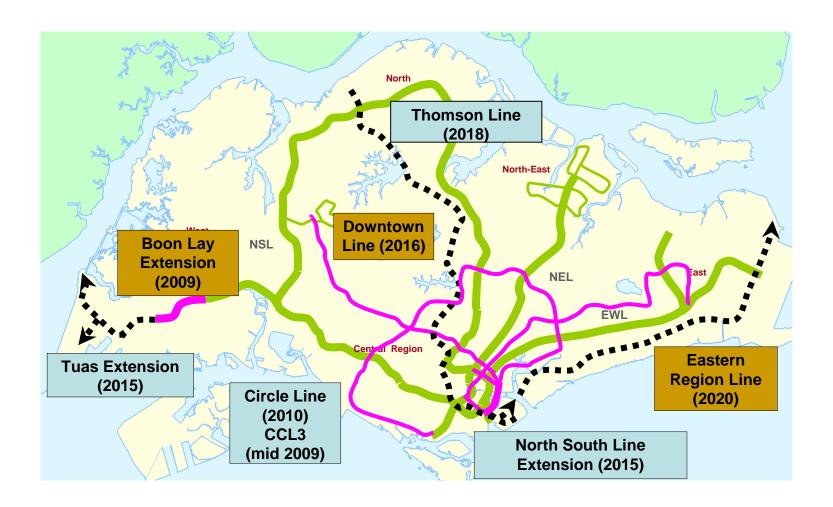
- Integrate transport facilities with building developments
- Integrated transport hubs to provide seamless transfer



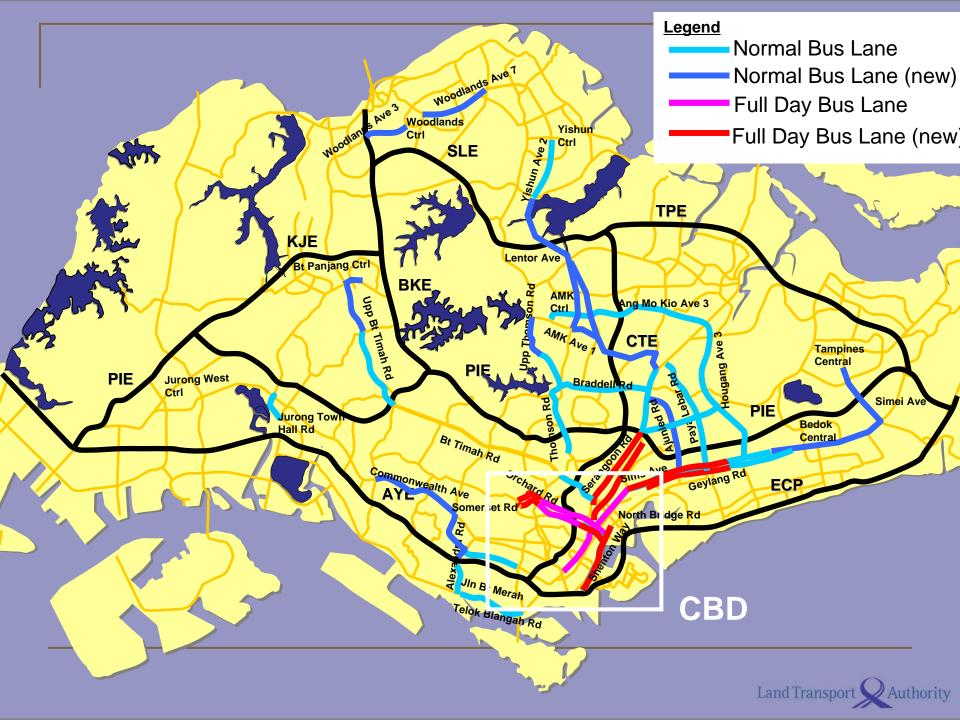












 Real time bus arrival info panels at another 20 bus stops

- Integrated real time bus arrival info via SMS at 50 bus stops with info panels
- Integrated PT Journey Planner

•Integrated real time bus arrival info at bus stops islandwide via various mobile platforms

- Integrated Multi-Modal Travel Information System
- -Integrated islandwide PT Map
- -PT Travel Advisor

May 08

July 08

March 2010

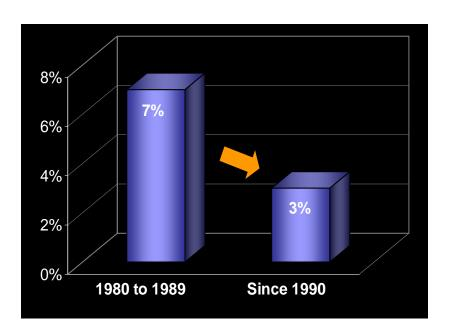
Longer term

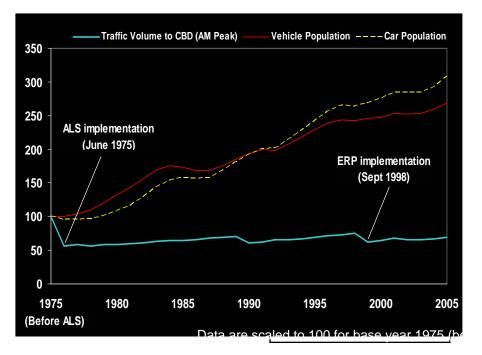




#### Ownership Measures:

- Vehicle Quota System (VQS)
- Electronic Road Pricing (ERP)







Lower vehicle population growth rate from 3% to 1.5%

from May 2009

	Growth Rate		
Quota Year 2009, 2010, 2011	1.5%		
To review after Quo	ota Year 2011		



#### Enhancing effectiveness of ERP

- Refining measurement of traffic speeds
- Revising ERP rate structure
- Managing congestion in city area

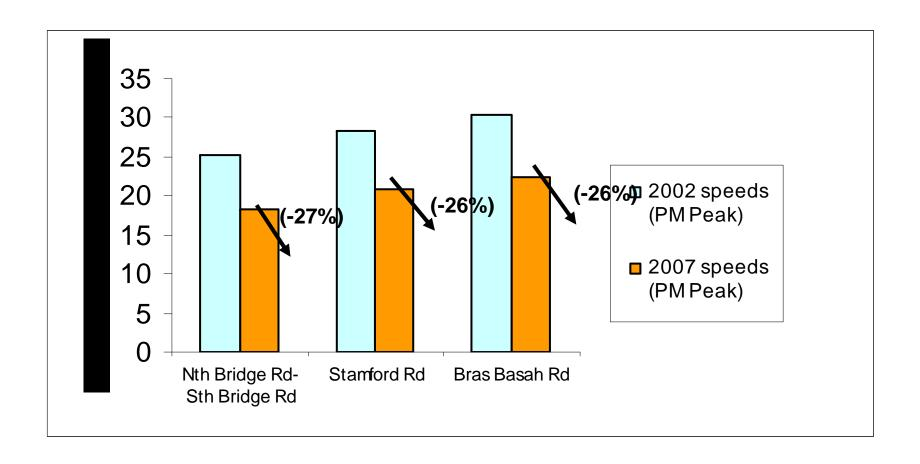


- Optimal speed threshold 45 kph (expressway), 20 kph (arterial road) set 10 years ago
- Threshold speeds are near "unstable" zone where "stopstart" traffic can occur
- Need to create a buffer to avoid "stop-start" situation
  - Use international practice of 85<sup>th</sup> percentile method to ensure at least 85% of motorists will enjoy smooth traffic on priced roads

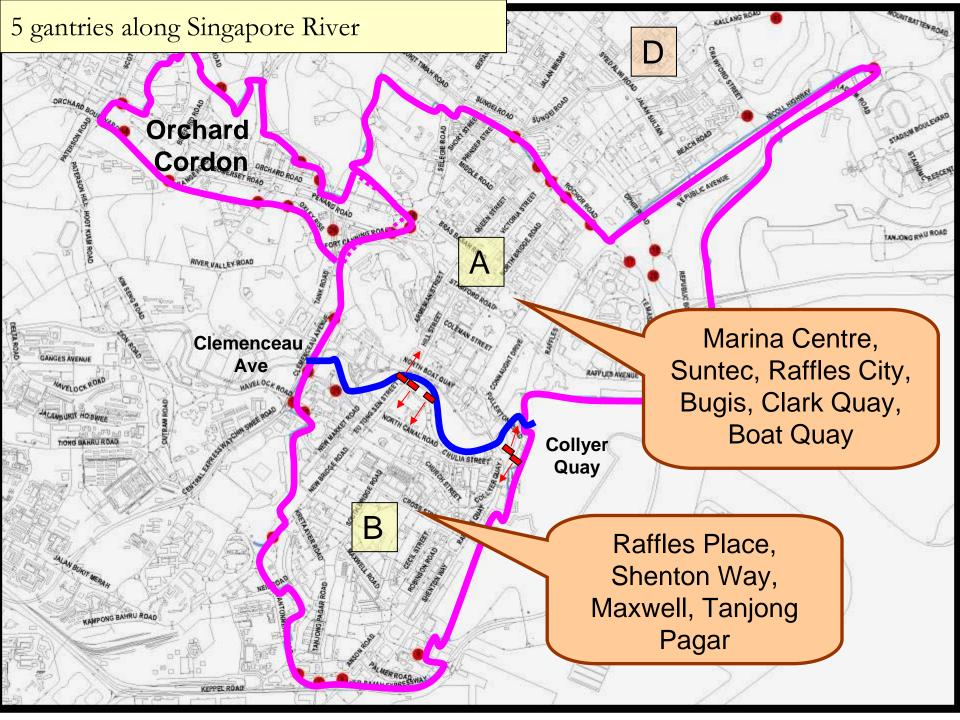
## Changes required for ERP to remain effective in influencing motorists' behavior

	Current	Revised
Based on initial rate per Passenger Car Unit (PCU)	\$1	\$2
Rate adjustment per PCU (Increase/reduction in rates when traffic speeds warrant)	\$0.50	\$1









### Meeting Diverse Needs: People- friendly

Urban Transport

#### By 2010

All access to transport nodes, and all public roads will be barrier free

40% of public bus fleet will be wheelchair-accessible; 100% by 2020

By 2011, 17 additional lifts at 16 MRT stations





# Meeting Diverse Needs: People- Friendly Urban Transport

- Land Transport Community Partnership Division
- Community Outreach Programme





### Meeting Diverse Needs: Social Equity

- The Affordability Indicator, which tracks public transport expenditure as a percentage of household income of a typical family using public transport, has been decreasing over the years.
- Fares are regulated by Public Transport Council using a fare cap formula
- Provide targeted help for the lower-income groups
  - Workfare Income Supplement Scheme, transport vouchers

#### Meeting Diverse Needs: Public Health

- Met USEPA yardsticks for pollutants including SO2, CO and NO2,
- except PM2.5
  - □ Annual average (23µg/m3) exceed USEPA standard (15µg/m3)
- Vehicle inspection regime to meet emission standards
- Diesel vehicles account for 50% for PM2.5
  - Ultra low sulphur fuel
  - New diesel vehicles must comply with Euro IV standards
    - 100% taxis will be Euro IV compliant by 2014
    - 40% of buses will be Euro IV compliant by 2010
    - Work towards 100% by 2020



Key CO<sub>2</sub> Contributors (2005) (kilo tonnes)


	Electricity Generation	Industry	Transport	Buildings	Consumers/ Households	Others
Primary Consumption (combust fuel)	19,315	13,465 (33%)	<b>7,056</b> (17%)	<b>325</b> (1%)	<b>216</b> (1%)	-
Secondary Consumption (use electricity)	4	8,328 (21%)	930 (2%)	<b>5,910</b> (15%)	3,415 (8%)	<b>732</b> (2%)
Overall		21,793 (54%)	<b>7,986</b> (19%)	<b>6,235</b> (16%)	3,631 (9%)	732 (2%)

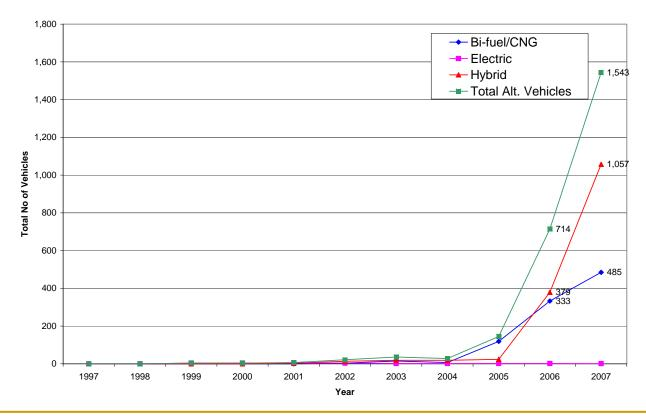
TOTAL CO<sub>2</sub> = 40,377 kilo tonnes

Target: 7% improvement in energy consumption and CO2 per capita for transport sector by 2020



- Fuel Economy Labeling Scheme
- Green Vehicle Rebates



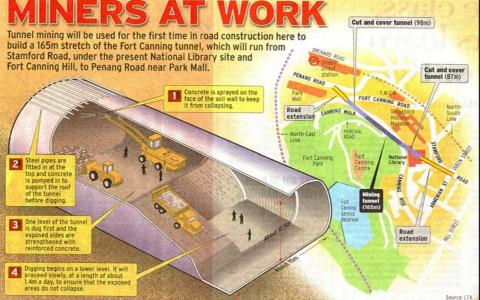






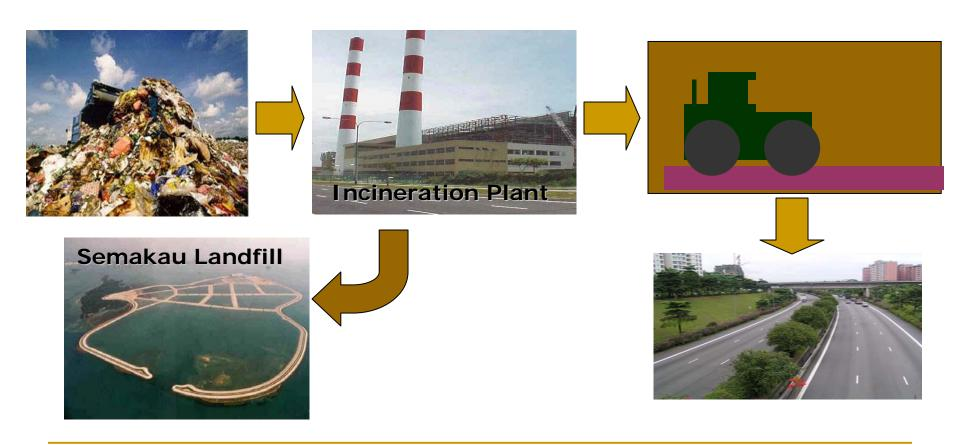
Construction methodology, station footprints and alignments of projects are planned to minimize impact on environmentally sensitive areas.

Indoor Stadium





 To study the use of new alternative/recycle waste material to supplement existing construction material for road pavement





# Meeting Diverse Needs: Traffic Noise Management

- Traffic noise at major expressways, arterial roads and from our rail system is able to comply with the 67 dBA limit.
- Noise from rails system: engineering designs and selection of quieter trains
- Noise from roads: planning and vehicle inspection.







# Meeting Diverse Needs: Non-motorised Transport

#### Cycling

- 6 month trial to allow foldable bicycles on board trains and buses during off-peak periods
- Safety signs at frequently used cycling routes
- Better bicycle parking facilities at MRT stations and bus interchanges

#### Walking

- Enhance connectivity to transport nodes
- 86% of our Pedestrian Overhead Bridges will be sheltered by 2010



#### Meeting Diverse Needs: Road Safety

- Won Prince Michael International Road Safety Award in December 2007
- Set up a National Safety Council (NSC) and National Road Safety Action Plan Committee
- Initiatives
  - Enhanced School zone
  - Black Spot Program







### Conclusion

A place where Singapore call home



### THANK YOU

