





The First mile: connecting rural communities to regional and urban markets

Dr Annabel Bradbury, ReCAP Deputy Team Leader









What is the First Mile?

- The primary transport segment between rural farms and markets
- The most inaccessible segment of the small-holder agricultural value chain in low income countries due to poor infrastructure and transport service provision
- First stage of crop movement, from field to roadside, or to the local market is the most expensive per tonne/km





CAP What is the Last Mile?

- Bringing essential services to the poorest people,
 whether in remote rural areas or in urban slums
- Lack of governmental capacity and resources prevents effective public provision of water, power, education, and health services
- The people and places that are under-served and excluded, where development needs are greatest and where resources are most scarce





UKAid Funded First Mile Project

- AfCAP commissioned TRL and IFRTD to undertake research into the:
 - Evaluation of the cost-beneficial improvement of first mile access on small-scale farming and agricultural marketing
- Aim to investigate the total economic benefits of improving initial access from the farm gate to the market, including impacts on crop deterioration and transport costs



Purpose and Objectives

- Investigate the cost-beneficial improvement of 'First Mile' access and the transport services required to move produce from the farm to nearest road or collection point
- Focus on all-season access and the income earning potential of small-scale farmers
- It explores the effect of road condition on crop deterioration and post-harvest losses







Focus of the First Mile Research

- Focus: challenges in the primary transport segment (between the farm and an all-season access road)
- Initial stages of crop movement that are the most expensive (tonne/km)
- First mile has the biggest transport constraints in terms of post-harvest losses and agricultural marketing
- Initial movements on local paths and tracks involving NMTs and IMTs



Rationale





- Small-holder agriculture provides one of the key pathways to poverty reduction through food security for people living in rural areas
- Agriculture in SSA employs 62% of the population and generates 27% of the GDP of these countries – it is not something we can ignore!

EST Forum 2018, Ulaanbaatar



Research Findings

- Role of different forms of transport in the small scale agricultural environment
- Low transport costs and crop wastage for French beans in Kenya
- High first mile transport costs and crop losses in the pineapple sector of Tanzania
- Engineering assessment of the road condition along the primary transport segment





Potential Outcomes

- Identification of elements of the transport system that can be improved in order to unlock growth in the smallholder value chain sector
- Guidelines and advice for road planners and engineers on the best location for access improvements and type of interventions 'beyond the road'
- Quantification of the economic benefits of better initial access
- A framework to provide advice to farmers and the authorities on the best pattern of transport
- Better understanding of the role of different forms of transport in the small scale agricultural environment







The Rural Access Index: Consolidation, Revision and Uptake

Dr Annabel Bradbury, ReCAP Deputy Team Leader







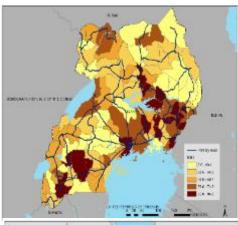


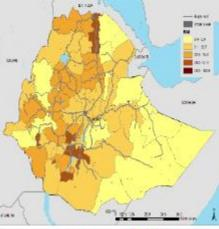
Rural Access Index (RAI) Task Group 1: Status Review

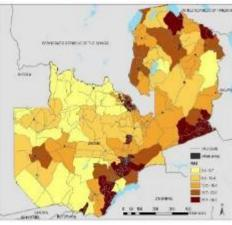
2006 RAI definition:

'Percentage of rural people who live within 2 km of an all season road as a proportion of the total rural population'

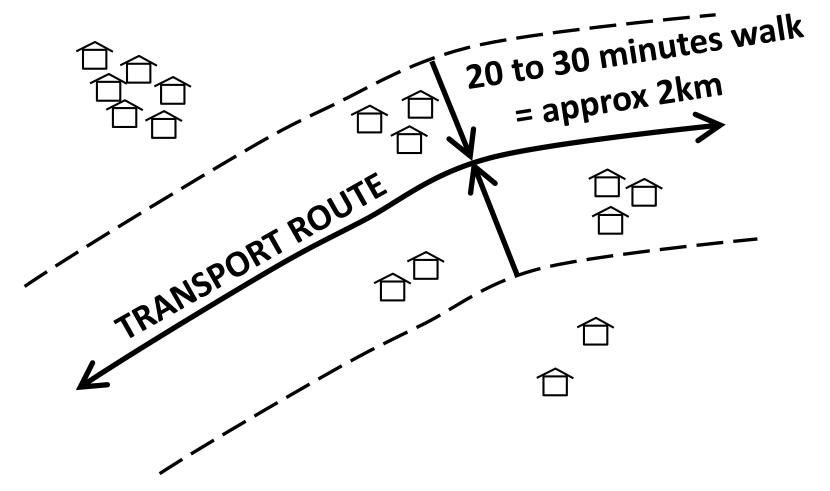
- 2015-16: methodology using spatial data to measure the rural access index
 - High resolution population distribution data
 - Detailed road condition
 - Online open data platform open data platform







The Rural Access Index (RAI)





SDG Target 9.1

Develop quality, reliable, sustainable and resilient infrastructure, including regional and trans-border infrastructure, to support economic development and human well-being, with a focus on affordable and equitable access for all.

SDG Indicator 9.1.1

Proportion of the rural population who live within 2 km of an all-season road.

World Bank is the "custodian" of SDG Indicator 9.1.1



Status of RAI and SDG 9.1.1

- SDG 9.1.1 is currently a Tier III indicator:
 - Tier III: No internationally established methodology or standards are yet available for the indicator, but methodology/standards are being (or will be) developed or tested.
- Aspiration to progress to Tier II, and ultimately Tier I:
 - Tier II: Indicator is conceptually clear, has an internationally established methodology and standards are available, but data are not regularly produced by countries.
 - Tier I: Indicator is conceptually clear, has an internationally established methodology and standards are available, and data regularly produced by at least 50% of countries




2015/2016

UKAid funding, through ReCAP, to update method of measuring the RAI

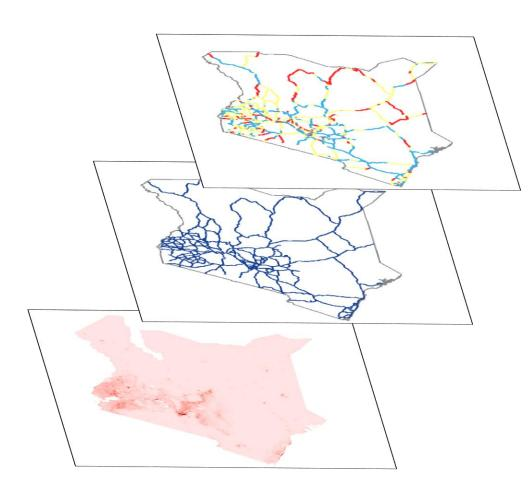
Pilot measurements in 8 ReCAP countries

Support moving SDG Indicator 9.1.1 to Tier II/Tier I

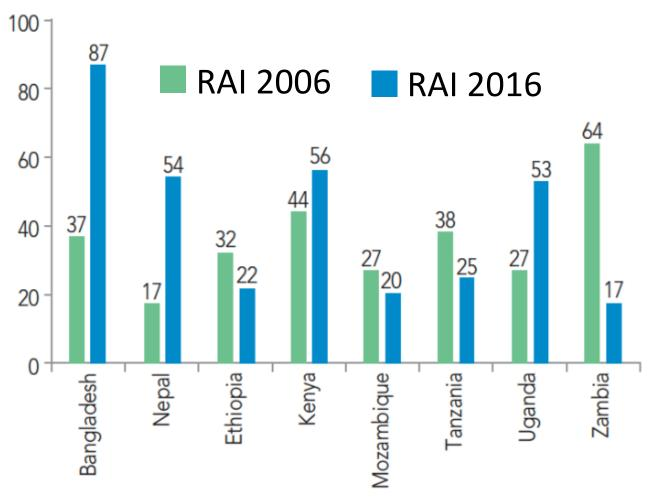


Taking advantage of available (and sustainable) spatial data, RAI is calculated by spatial software

- Where do people live?
 - Global population data are available
- Where does the road network exist?
 - Georeferenced road network (government-owned, open data)
- In what condition?
 - Data exist, though often fragmented
 - Relevant issues: How to maintain road asset management system?
- Overlapping the above, the RAI is estimated by spatial software



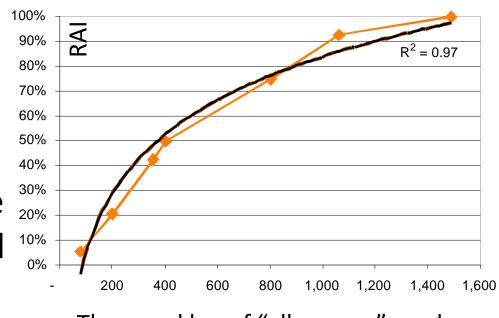
Comparison of 2006 and 2016 results





Financing of infrastructure & maintenance

- What level of RAI can be achieved within realistic infrastructure spending?
- What level of RAI can be sustained by future road maintenance finance?



Thousand km of "all-season" road

 Maximum achievable RAI is country specific



Rural Access Index – Task Group 2

- Objective: Scale-up implementation of the RAI across UN member countries and advance SDG 9.1.1 from Tier III to Tier II
- Aim: Develop, propose, and agree on harmonised approach to data collection and measurement of RAI
- Approach: Revise the measurement framework to:
 - Meet international standards
 - Provide a clear framework for data validation
 - Ensure consistent and rigorous data collection
- Task Group 2: Trial proposed measurement framework in ~4 Re©AP countries

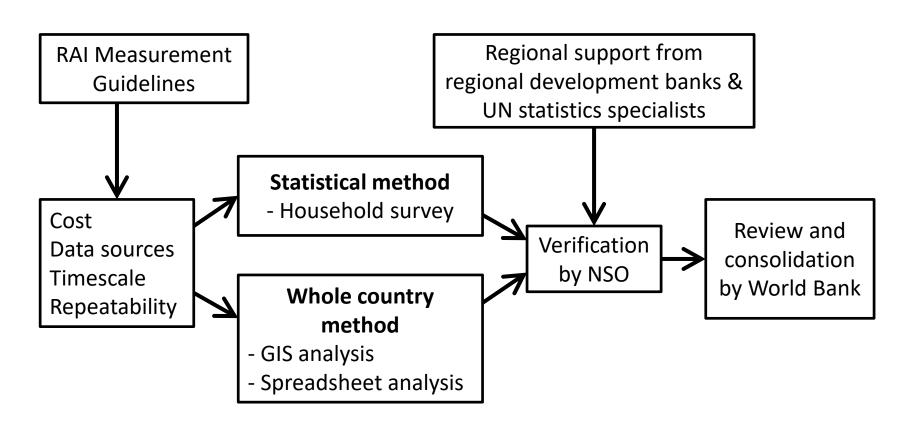


Rural Access Index – Task Group 3

- Application of RAI and scale up to all ReCAP countries
- Process for implementing the measurement framework by at least 30 ReCAP and non-ReCAP countries
- Contingent on firm commitment of funding and commitment to enable implementation
- Foundations for delivering a longer term programme in 50% of UN countries by 2025



Overview of RAI Measurement Methodology





Summary of Intended Outcomes

- RAI database of all UN countries
- RAI measurement methodology guidelines
- RAI web page with access to database and guidelines
- Achieve Tier II and ultimately Tier I target for SDG indicator 9.1.1
- Knowledge exchange on RAI data among MDBs,
 United Nations and National Statistics Offices





Thank you for your attention

www.research4cap.org

Follow ReCAP on:







